

PLANNING NOTICE

An application has been received for a Permit under s.57 of the Land Use Planning Approvals Act 1993:

APPLICANT:	M McVee - PA\24\0215
PROPERTY ADDRESS:	318 Wiiteena Road JACKEYS MARSH (CT: 157619/0)
DEVELOPMENT:	Residential outbuilding (BBQ shelter) - site coverage, karst.

The application can be inspected until **Tuesday, 7 May 2024**, at www.meander.tas.gov.au or at the Council Office, 26 Lyall Street, Westbury (during normal office hours).

Written representations may be made during this time addressed to the General Manager, PO Box 102, Westbury 7303, or by email to planning@mvc.tas.gov.au. Please include a contact phone number. Please note any representations lodged will be available for public viewing.

If you have any questions about this application please do not hesitate to contact Council's Planning Department on 6393 5320.

Dated at Westbury on 20 April 2024.

Jonathan Harmey

GENERAL MANAGER

APPLICATION FORM



PLANNING PERMIT

Land Use Planning and Approvals Act 1993

- Application form & details MUST be completed IN FULL.
- Incomplete forms will not be accepted and may delay processing and issue of any Permits.

			OFFICE USE ONLY
Property No:		Assessment No:	
DA\	P	A\	PC\
	y received a Planr	n illegal building work? ning Review for this proposal? er required?	YesNoIndicate by ✓ boxYesNoYesNo
PROPERTY DET	TAILS:		
Address:	318 Wiiteena	Road	Certificate of Title: 157619/0
Suburb:	Jackeys Mars	sh TAS	Lot No:
Land area:	82.76ha		m^2 / ha
Present use of land/building:	Common land		(vacant, residential, rural, industrial, commercial or forestry)
Does the applicaHeritage Listed I	_	n Land or Private access via a Cro	own Access Licence:
DETAILS OF US	E OR DEVELO	PMENT:	
Indicate by ✓ box	Building wor	k Change of use Other	☐ Subdivision ☐ Demolition
Total cost of develo	spment \$20	0,000 Includes total cos	st of building work, landscaping, road works and infrastructure
Description of work:	Q Shelter		
Use of building:	sidents hang c		n use of proposed building – dwelling, garage, farm building, ory, office, shop)
New floor area:	23.5	m ² New building height:	2.8 m
Materials:	External walls:	Wood and brick	Colour: Natural
	Roof cladding:	Colourbond	Colour: Dark grev



RESULT OF SEARCH

RECORDER OF TITLES



SEARCH OF TORRENS TITLE

VOLUME	FOLIO
157619	0
EDITION	DATE OF ISSUE
1	13-Aug-2009

SEARCH DATE: 17-Apr-2024 SEARCH TIME : 01.01 PM

DESCRIPTION OF LAND

Parish of NOIA Land District of WESTMORLAND The Common Property for Strata Scheme 157619 Derivation: Lot 14957 Gtd to J Peterwood the Younger Prior CT 208351/1

SCHEDULE 1

STRATA CORPORATION NUMBER 157619, WIITEENA

SCHEDULE 2

Reservations and conditions in the Crown Grant if any STR157619 FIRST BY-LAWS lodged with the strata plan C274199 INSTRUMENT creating Restrictive Covenant pursuant to section 37B of the National Parks & Wildlife Act 1970 Registered 22-Jan-2001 at noon APPLICATION for registration of change of by-laws D97267 Registered 17-Jul-2013 at noon D111440 Order of the Recorder of Titles Registered 14-Aug-2014 at noon D155251 APPLICATION for registration of change of by-laws Registered 02-Feb-2015 at noon

UNREGISTERED DEALINGS AND NOTATIONS

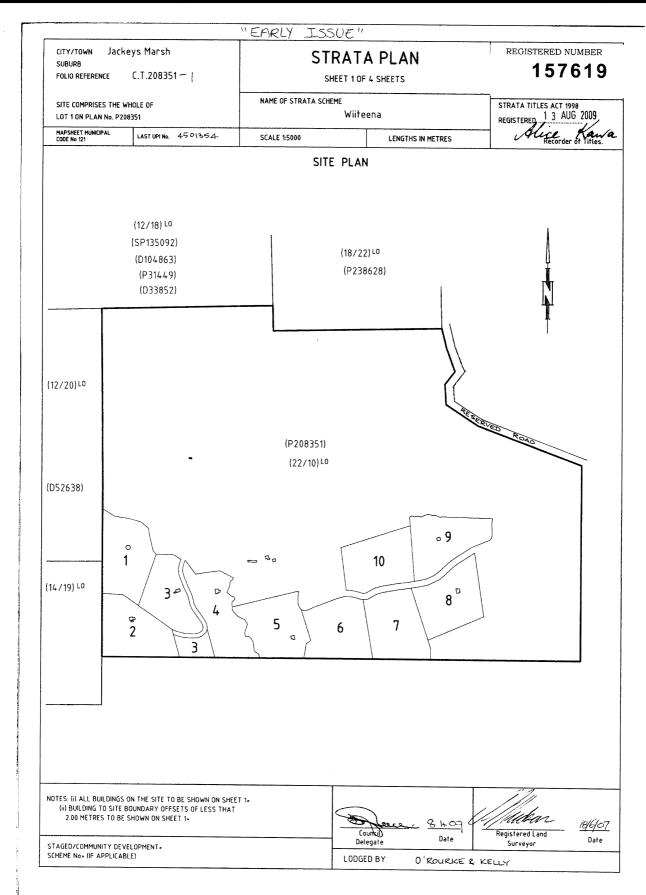
APPLICATION for Relief under Part 9 of the Strata
Titles Act 1998 Lodged by Leah Kuperstein, 318
Wiiteena Road, Jackeys Marsh, Tas. 7304 on
28-Sep-2016 BP: E66836
APPLICATION for Relief under Part 9 of the Strata
Titles Act 1998 Lodged by North West Strata Group,
P O Box 270 Port Sorell on 29-May-2023 BP: E329031



RECORDER OF TITLES



Issued Pursuant to the Land Titles Act 1980



Search Date: 17 Apr 2024

Search Time: 01:01 PM

Volume Number: 157619

Revision Number: 04

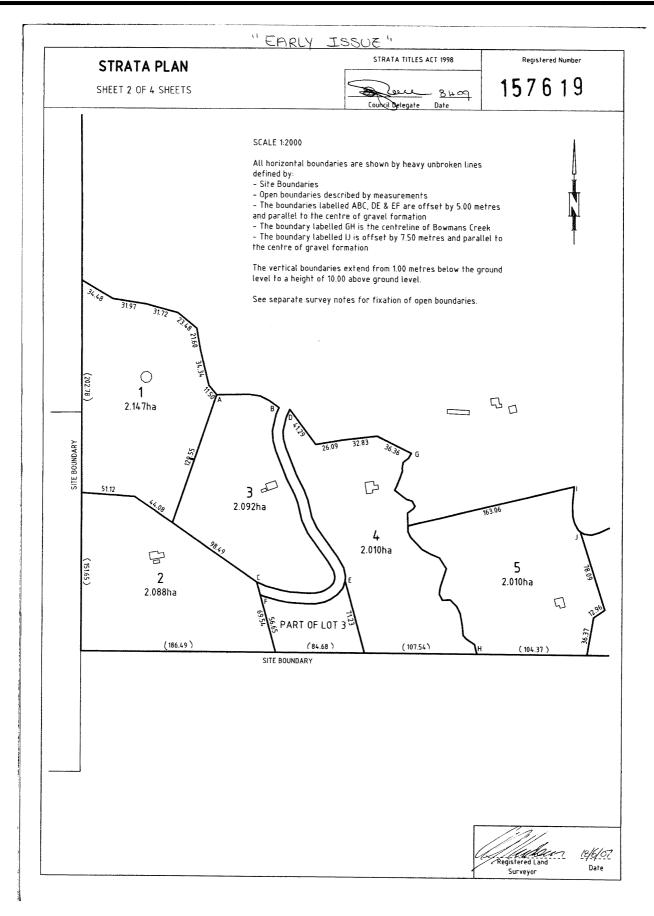
Page 1 of 4



RECORDER OF TITLES



Issued Pursuant to the Land Titles Act 1980



Search Date: 17 Apr 2024

Search Time: 01:01 PM

Volume Number: 157619

Revision Number: 04

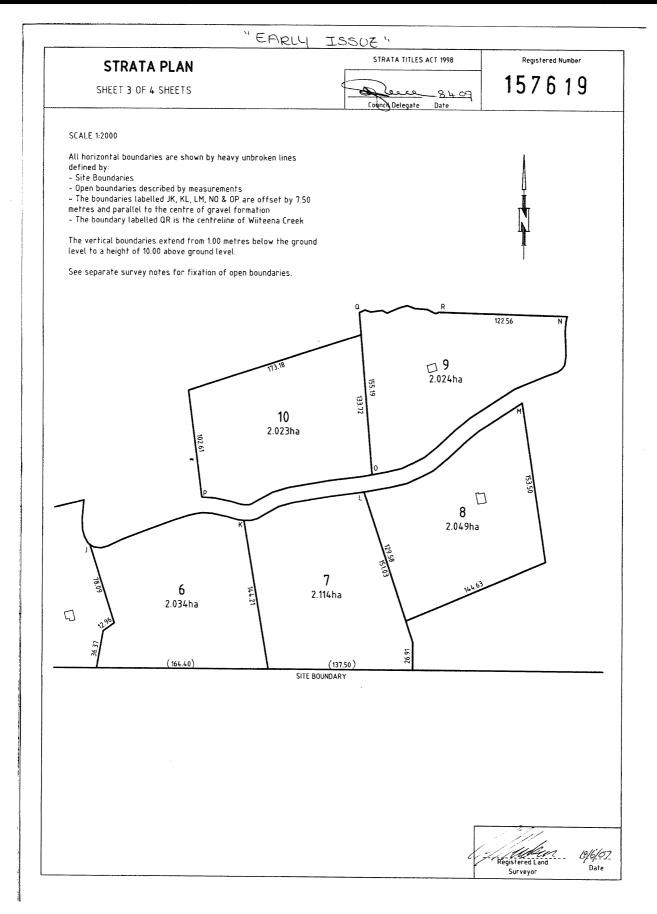
Page 2 of 4



RECORDER OF TITLES



Issued Pursuant to the Land Titles Act 1980



Search Date: 17 Apr 2024

Search Time: 01:01 PM

Volume Number: 157619

Revision Number: 04

Page 3 of 4



RECORDER OF TITLES



Issued Pursuant to the Land Titles Act 1980

" EARLY	ISSUZ'	
STRATA PLAN SHEET 4 OF 4 SHEETS	STRATA TITLES ACT 1998	Registered Number 157619
NAME OF BODY CORPORATE A Wiiteena		
ADDRESS FOR THE SERVICE OF NOTICES: North West Strata Gr	oup, P O Box 270, Shearwater, Tas	. 7307; 0460711674
SURVEYORS CERTIFICATE	COUNCIL CER	TIFICATE
iAlan John Hudson of Burnie	certify that the Meander Valley	Council has:
a surveyor registered under the Surveyors Act 2002 certify that the building or buildings erected on the site and drawn on sheet 1 of this plan are within the site boundaries of the folio stated on sheet 1 and any encroachment beyond those boundaries is properley authorised according to law.	(a) approved the lots shown in this plan (b) issued this certificate of approval in with section 31 of the Strata Titles Ai	accordance
//////////////////////////////////////	Counch Delegate	8 4 09 7/2007 date ref no
GENERAL UNIT ENŢI	LEMENTS	
UNIT		

LOT No	UNIT ENTITLEMENT
1	1
2	1
3	1
4	1
5	1
6	1
7	1
8	1
9	1
10	1
	The second secon
- Jane	
	· · · · · · · · · · · · · · · · · · ·
	· · · · · · · · · · · · · · · · · · ·
	40
TOTAL	10

Search Date: 17 Apr 2024

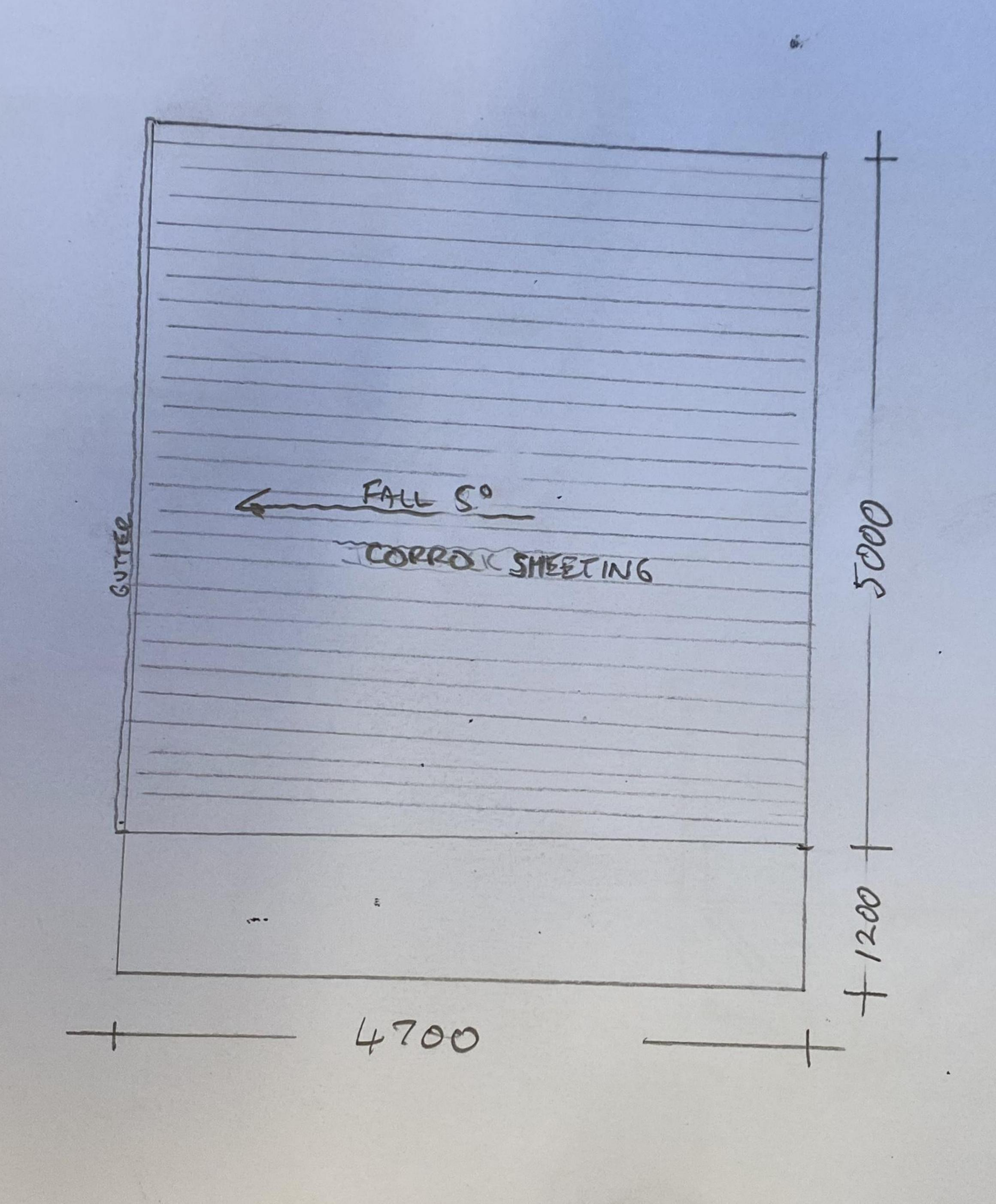
Search Time: 01:01 PM

Volume Number: 157619

Revision Number: 04

Page 4 of 4





AREA OF BUILDING FOOTPRINT 23.5 m2

MAY HEIGHT 2800 mm

N

PROJECT NUMBER WIA OOI TSSUE DATE:

ISSUE DATE: 261021

Wiiteena PICNIC SHELTER PLOOR PLAN 1 ROOF PLAN

DRAWING STATUS PLANING RELIEW DRAWING SCALE

:50

LAYBUT ID: PLANWING REVIEW

